

State Route 37 Sears Point to Mare Island Improvement Project

February 2, 2022, 5:30 to 7:00 PM















Agenda

- Resilient 37 Program
- State Route (SR) 37 Sears Point to Mare Island Improvement Project
- Draft Environmental Document and analysis
- Project schedule
- How to provide comments
- Question and answer session

Meeting Format

- Presentation
- Question and answer session
 - Use 'Q&A' for written comments and 'Raise Hand' for verbal comments
 - Webinar questions are not official public comments
- Submit official comments by e-mail or mail

SR 37 Video

HTTPS://MTC.CA.GOV/PLANNING/RESILIENCE/STATE-ROUTE-37

Resilient SR 37 Corridor – Phased Implementation Concurrent Project Development. Deliver Early Community Benefits.

- Sears Point to Mare Island Improvement Project
- Transit and Carpool Services
- Flood Protection Project



- SR 37 Corridor SLR Adaptation Project (I-80 US101)
- Advanced Mitigation/ Resource Restoration
- Bike/Pedestrian/Public Access
- Transit with Tomorrow's Technology



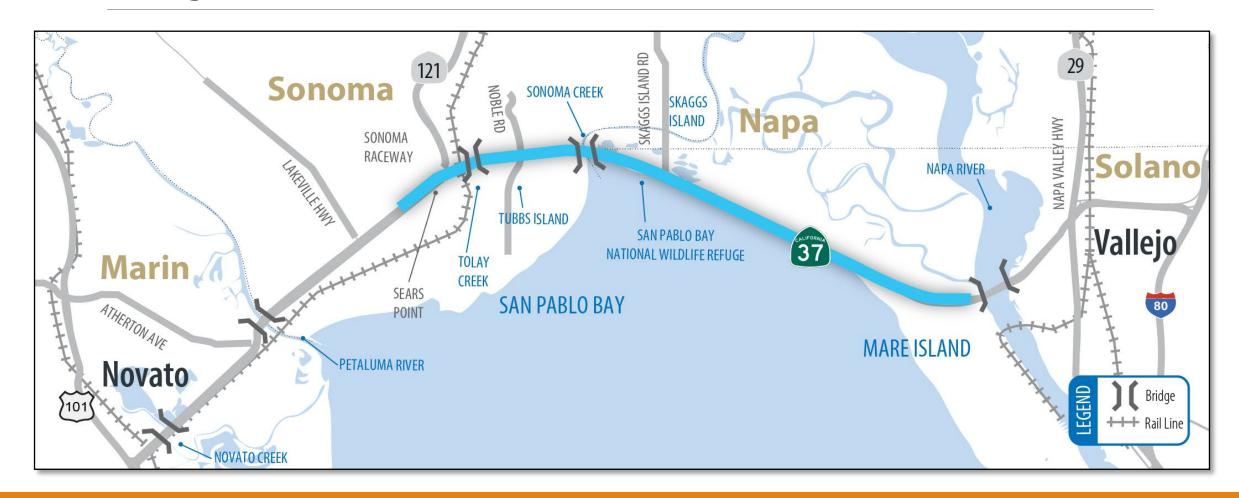
Today

2025

2040

2050

Project Location



Project Purpose and Need

Purpose:

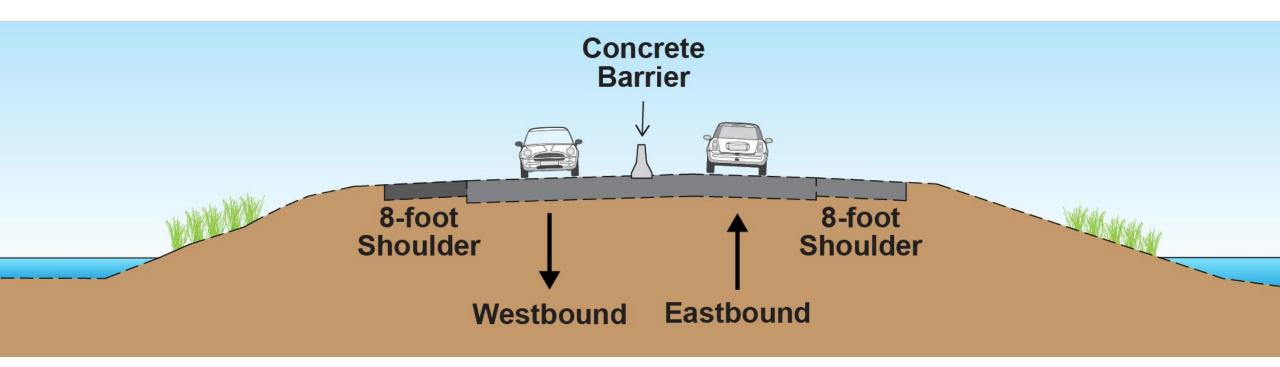
- Improve traffic flow and peak travel times
- Increase vehicle occupancy (number of people per vehicle)

Need:

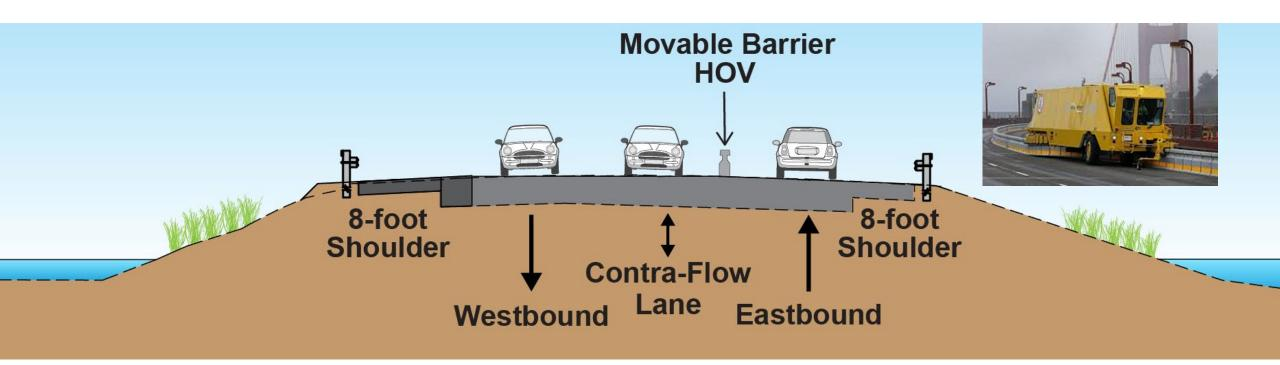
- Address recurring congestion between SR 121 and Mare Island, where the highway narrows to one lane in each direction
- Meet current and anticipated future transportation demand



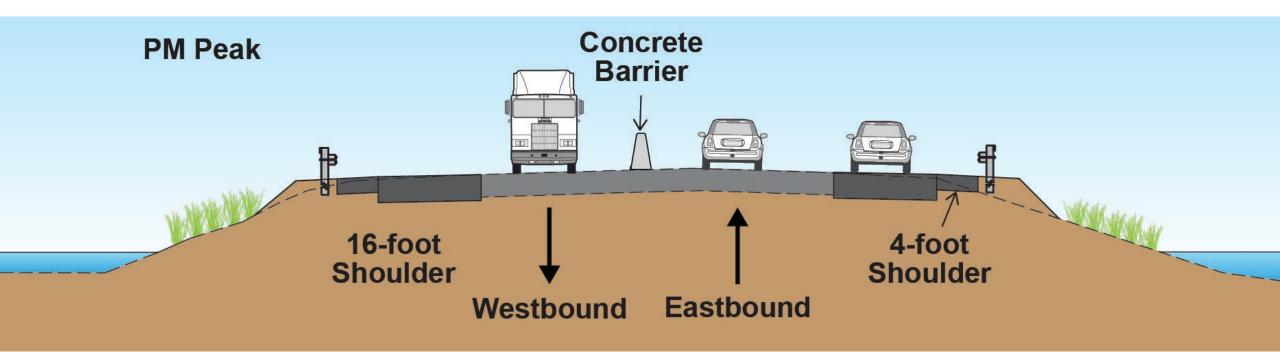
No Build Alternative



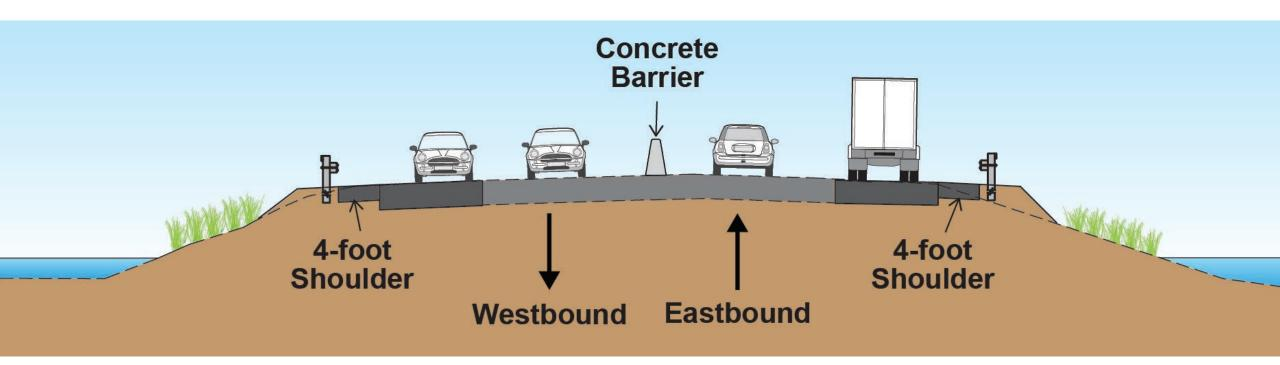
Alternative 1: Three-Lane Contra-Flow with Moveable Median Barrier



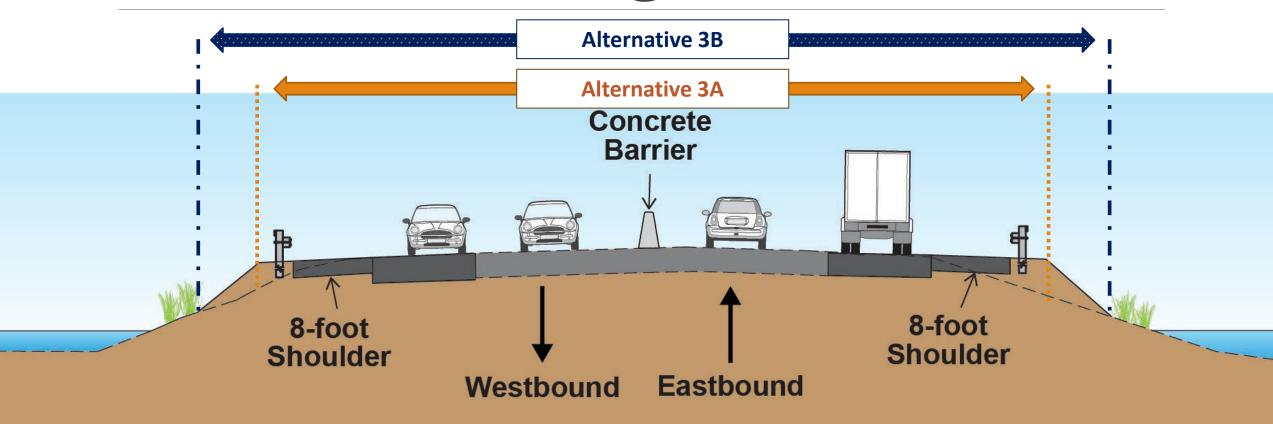
Alternative 2: Part-Time Use Lane in Outside Shoulders During Peak Periods



Alternative 3A: Four Lanes




Alternative 3B: Four Lanes, Widening at Sonoma Creek Bridge




SR 37 Project Elements:

Existing Conditions




SR 37 Project Elements:

32-Inch Movable Median (Alternative 1); and Outside Guard Rail (option for all build alternatives)



SR 37 Project Elements:

42-Inch Median Barrier (Alternative 2, 3A, and 3B); Concrete Rail (option for all build alternatives)



Tolling: Legislation, Funding, and Equity



Draft Environmental Impact Report/Environmental Assessment

VOLUME 1 SECTIONS:

- Project purpose and need
- Environmental setting and impacts
- Avoidance, minimization and mitigation measures
- Required agency coordination and permits

VOLUME 2 APPENDICES:

- Map book
- Section 4(f)
- Consultation and coordination
- List of technical studies
- Environmental commitments record
- USFWS and NOAA Fisheries species lists

State Route 37 Sears Point to Mare Island Improvement Project

State Route 37 from State Route 121 to Mare Island Napa, Sonoma, and Solano Counties, California

04-SON-SR 37 (PM 2-9/6 2); 04-SOL-SR 37 (PM 0-N/7 4)

EA - 04-10/7600; EFIS - 0418000329

Draft Environmental Impact Report/
Environmental Impact Report/
Environmental Assessment

VOLUME 1

State of California, Department of Transportation

The environmental leview, consultation, and any other actions required by applicable Federal environmental laws for this project are being, or have been, carried out by California C

State Route 37 Sears Point to Mare Island Improvement Project

State Route 37 from State Route 121 to Mare Island Napa, Sonoma, and Solano Counties, California

04-SON-SR 37 (PM 2.96.2); 04-SOL-SR 37 (PM 0.0/R7.4)

EA – 04-107600; EFIS – 0418000329

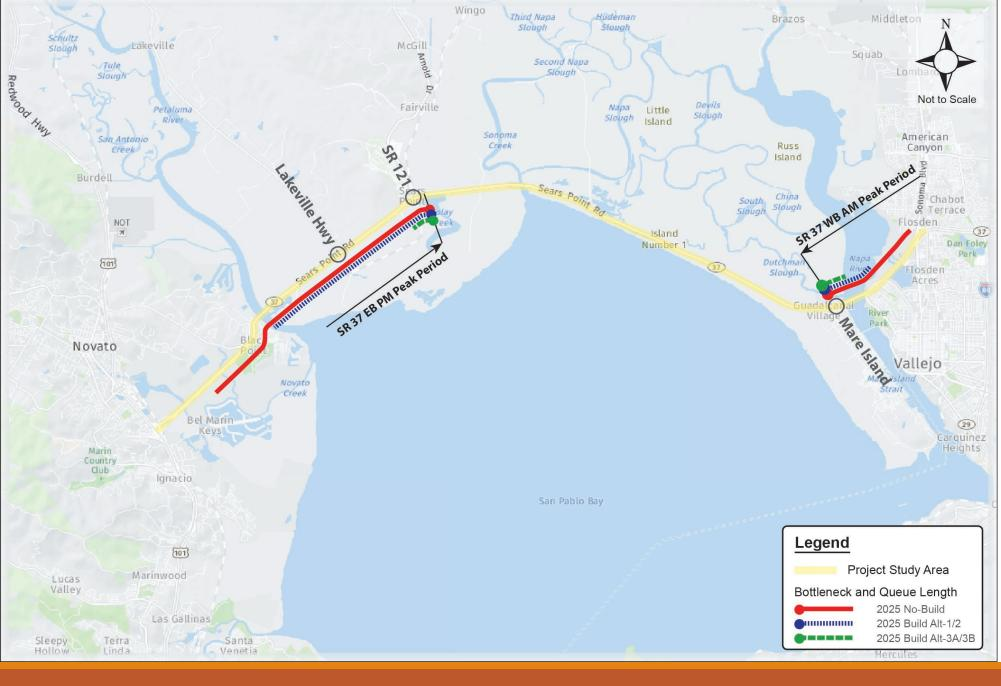
Draft Environmental Impact Report/
Environmental Assessment

VOLUME 2 - APPENDICES

**Prepared by the State of California, Department of Transportation

The environmental review, consultation, and any other actions required by applicable Federal environmental laws for the project are being, or have been, carried out by California publications of the project are being, or have been, carried out by California publications of the project are being, or have been, carried out by California publications of the project are being, or have been, carried out by California publications of the project are being, or have been, carried out by California publications of the project are being, or have been, carried out by California publications of the project are being, or have been, carried out by California publications.

January 2022



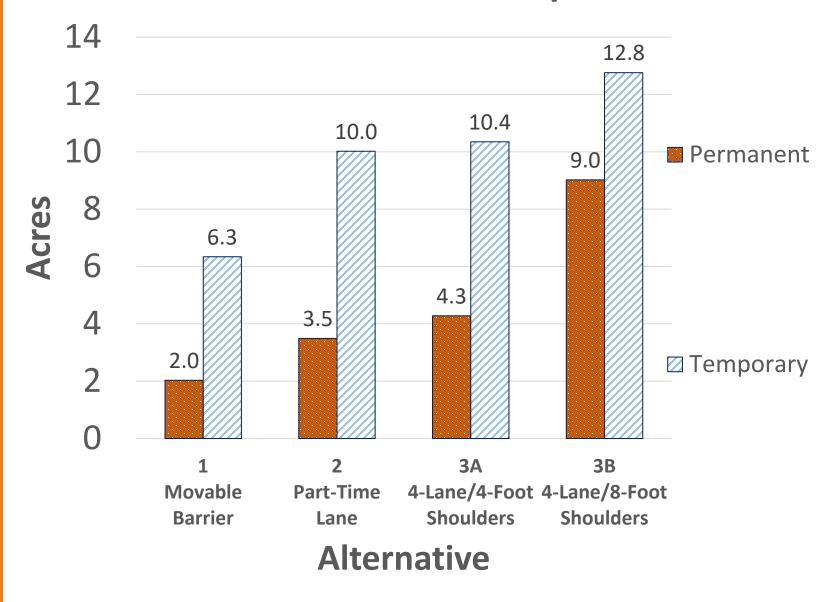
Traffic:
Modeled
Bottleneck
and Queue
Lengths
Year 2025

Environmental Impacts: Habitat

Wetlands and Waters by Alternative

(All values are rounded to the nearest 0.1 acre)

Wetlands and Waters Impact Areas



Mitigation Measures

- Special status species
- Wetland and waters
- USFWS Refuge land acquisition
- Vehicle miles traveled and greenhouse gas emissions
 - tolling and/or
 - bus transit
- Stormwater treatment







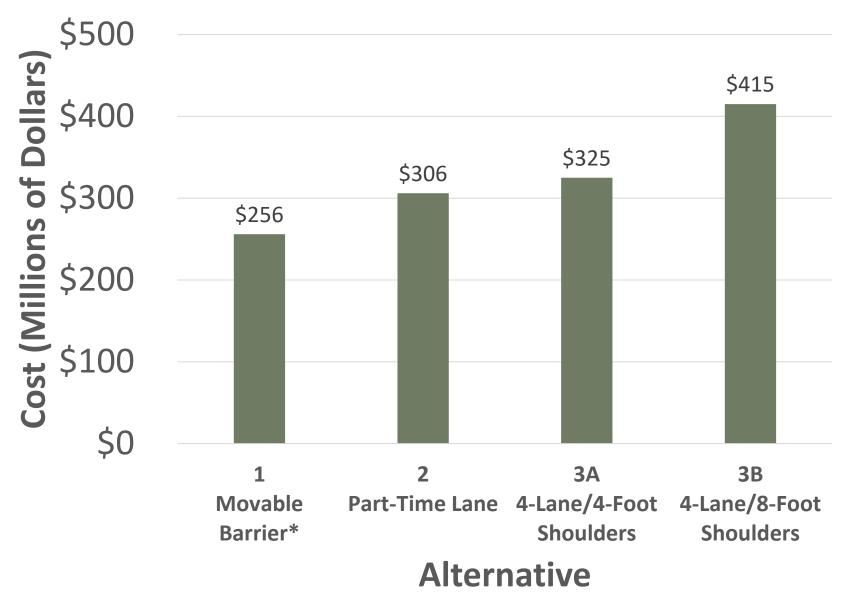
Corridor Considerations

- Public access
- Bicycle transportation
- Support emergency vehicle access
- Obtain public feedback

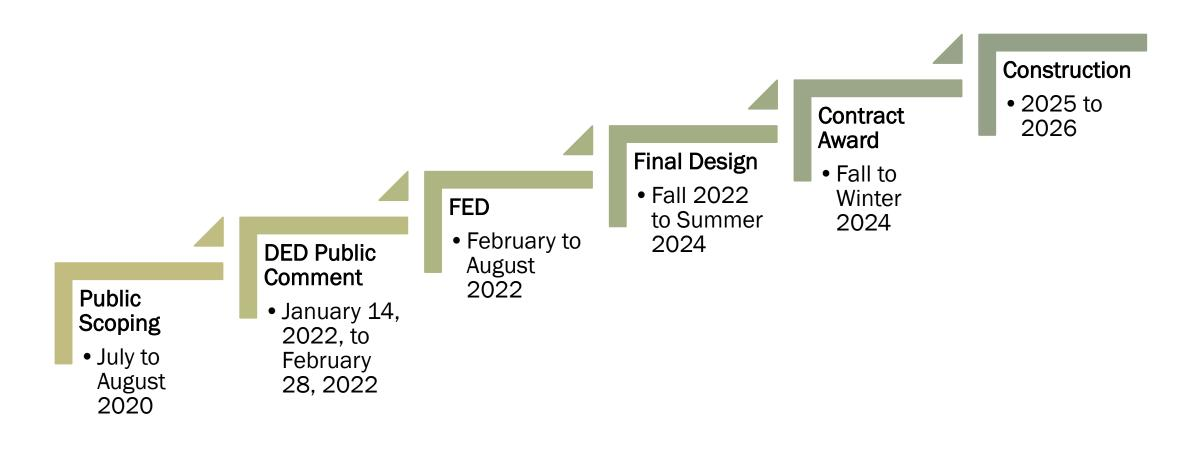
Estimated Total Project Costs

*Alternative 1 cost does not include additional estimated \$2 million annual operations and maintenance costs for the movable barrier

Estimated Project Cost



Project Timeline



Draft EIR/EA Availability

Available for download here:

https://dot.ca.gov/caltrans-near-me/district-4/d4-popular-links/d4-environmental-docs#district-wide

Public Comment Period

Provide formal comments in writing by the deadline **February 28, 2022,** to:

Yolanda Rivas, Senior Environmental Planner

Via email: <u>stateroute37@dot.ca.gov</u>

Via postal mail:
Department of Transportation, District 4

ATTN: Yolanda Rivas

P.O. Box 23660, MS-8B

Oakland, CA 94623-0660

Question and Answer How to Participate



Written: Use the "Q&A" icon



- Verbal:
 - Use the "Raise hand" icon



- Or if you are dialing in by phone, press *9 to raise your hand
- We'll call on you by name or last digits of phone number when it's your turn to speak
- Verbal comments will have a <u>2-minute time limit</u>
- Phone only? Contact Catherine Clark at (510) 874-1756 to have a question typed in on your behalf.
- Questions asked during this webinar are not official public comments
- Submit official comments by e-mail or mail

Question and Answer: Panelists

Caltrans:

- Ricky Gao Regional Project Manager
- Yolanda Rivas Senior Environmental Planner

Metropolitan Transportation Commission

- Kevin Chen Project Manager
- Jeanette Weisman SR 37 Corridor Program Manager

Sonoma County Transportation Authority

 James Cameron – Chief Deputy Executive Director

Solano Transportation Authority

Anthony Adams – Senior Project Manager

Napa Valley Transportation Authority

 Danielle Schmitz – Director, Capital Development & Planning

Consultant Team

- Jeff Zimmerman Environmental Lead
- Ramsey Hissen Senior Transportation Engineer
- Joy Villafranca Project Engineering Manager
- Ravi Puttagunta Senior Transportation Planner
- Dillon Lennebacker Environmental Planner
- Stephanie Osby Environmental Planner